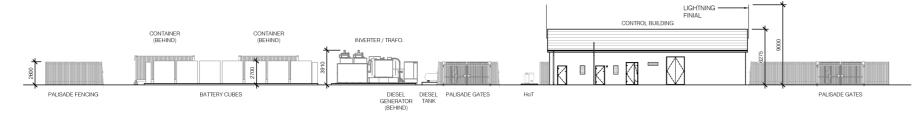
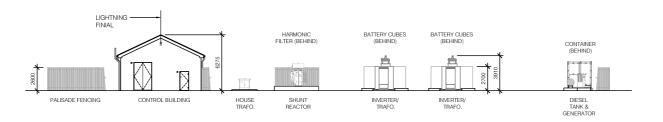


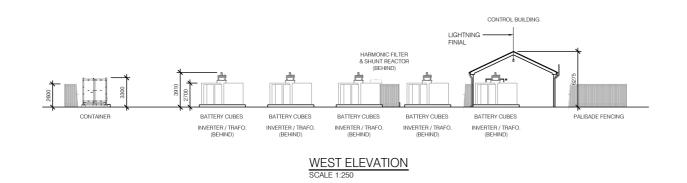
NORTH ELEVATION SCALE 1:250



SOUTH ELEVATION SCALE 1:250



EAST ELEVATION SCALE 1:250



700003767-RAM-MA-IA_Fig2.6ControlBuilding_03.pa

All units given in mm

Figure Title Indicative Control Buildin Layout	ıg
Project Name West Torrisdale Wind Fa EIA Report	rm
Project Number 1700003767	Figure No. 2.6
Date November 2023	Prepared By AB
_{Scale} Not to Scale	Issue 1
Client	
RAMBOLL	