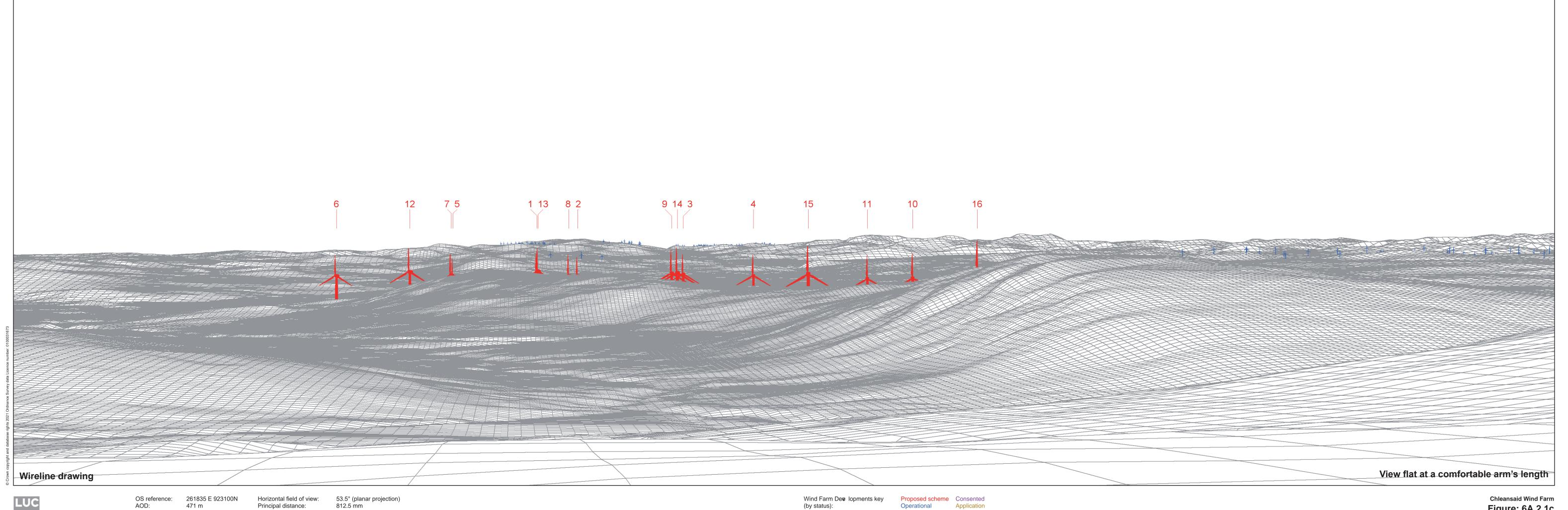


Direction of view: 190° Nearest turbine: 4.36 km

841 x 297 mm (half A1) Correct printed image size: 820 x 260 mm

Under construction Appeal/PLI




Direction of view: 185°
Nearest turbine: 4.36 km

Horizontal field of view: 53.5° (planar projection)
Principal distance: 812.5 mm
Paper size: 841 x 297 mm (half A1)
Correct printed image size: 820 x 260 mm

Wind Farm Developments key (by status):

Under construction Appeal/PLI






Direction of view: 185° Nearest turbine: 4.36 km

Horizontal field of view: 53.5° (planar projection)
Principal distance: 812.5 mm Correct printed image size: 820 x 260 mm

841 x 297 mm (half A1) Camera height: 1.5 m

Nikon D750 50mm Fixed Focal Length Photography Date: 23/04/2021 Photography Time: 18:25:00

Exposure adjustments have been applied to this range of photography to replicate light levels at dusk. This manipulated visual has been provided for indicative purposes only.





Direction of view: 185° Nearest turbine: 4.36 km

Horizontal field of view: 53.5° (planar projection)
Principal distance: 812.5 mm Correct printed image size: 820 x 260 mm

841 x 297 mm (half A1) Camera height: 1.5 m

Nikon D750 50mm Fixed Focal Length Photography Date: 23/04/2021 Photography Time: 18:25:00

Exposure adjustments have been applied to this range of photography to replicate light levels at dusk. This manipulated visual has been provided for indicative purposes only.